Ecosystem
Restoration
Progress Review
for the Delta and
Suisun Marsh

Dylan Chapple, Senior Environmental Scientist

Delta Science Program

Delta Stewardship Council Meeting, November 17th 2022



Delta Plan Chapter 4 Amendment

- Target: 60-80k acres of restoration targeted by 2050 above 2007 baseline
 - Based on existing science-based recovery plans
- **Gap:** What progress has been made towards these targets since 2007?
 - First time this question has been answered
 - Journal paper
- Delta Plan Interagency Implementation Committee Restoration Subcommittee
 - Operationalizing restoration targets across agencies with Tribal and community input

DRAFT CHAPTER 4

Protect, Restore, and Enhance the Delta Ecosystem



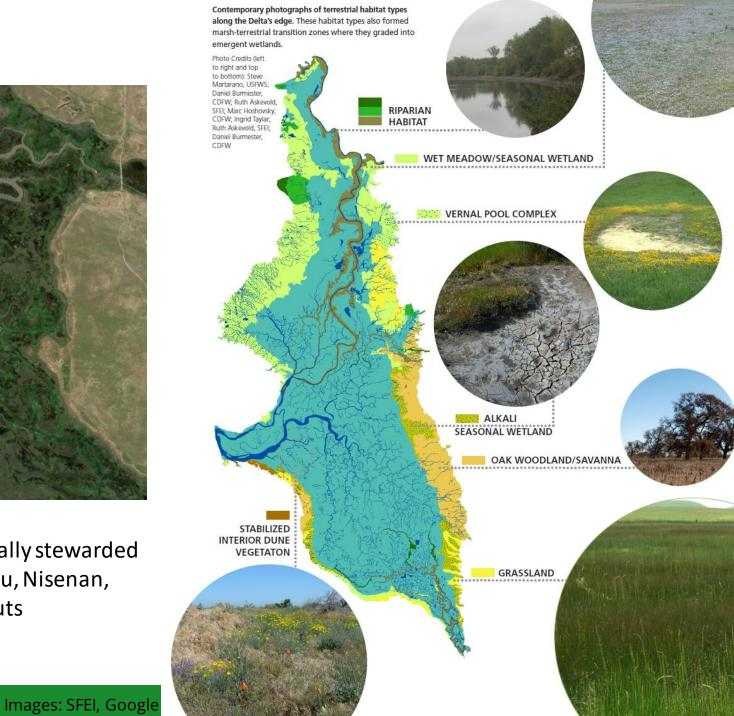




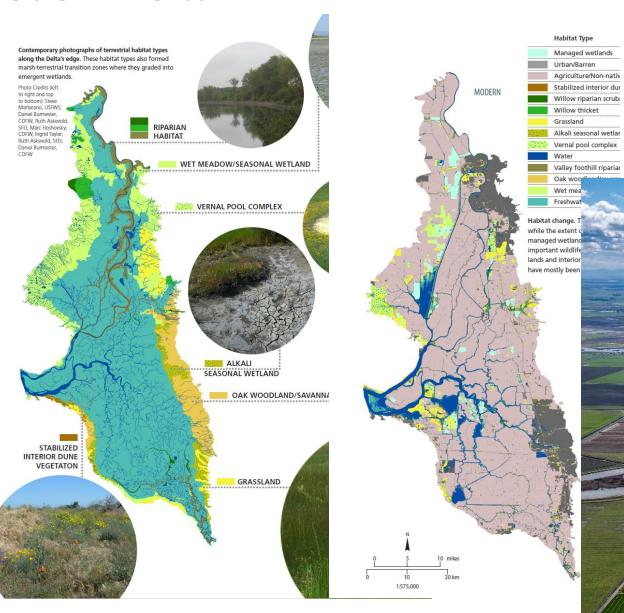
Historical Delta



Ancestral and current un-ceded territory historically stewarded by Bay Miwok, Coast Miwok, Plains Miwok, Maidu, Nisenan, Ohlone, Patwin, Pomo, Wappo, Wintun, and Yokuts




Modern Delta



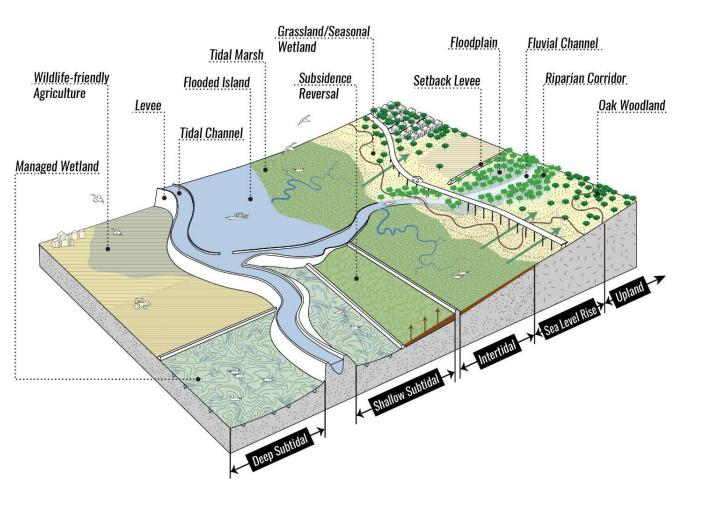
Habitat Type	Historical	Modern	% Change
Managed wetlands	0	9,454	00
Urban/Barren	0	35,517	00
Agriculture/Non-native/Ruderal	0	216,085	00
Valley foothill riparian	15,608	4,010	-74
Oak woodland/savanna	20,460	0	-100
Wet meadow/Seasonal wetland	37,561	2,445	-93
Freshwater emergent wetland	193,224	4,253	-98

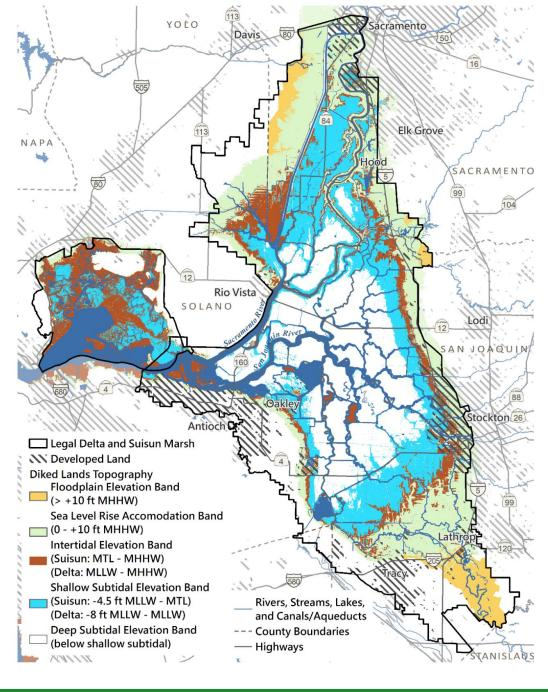


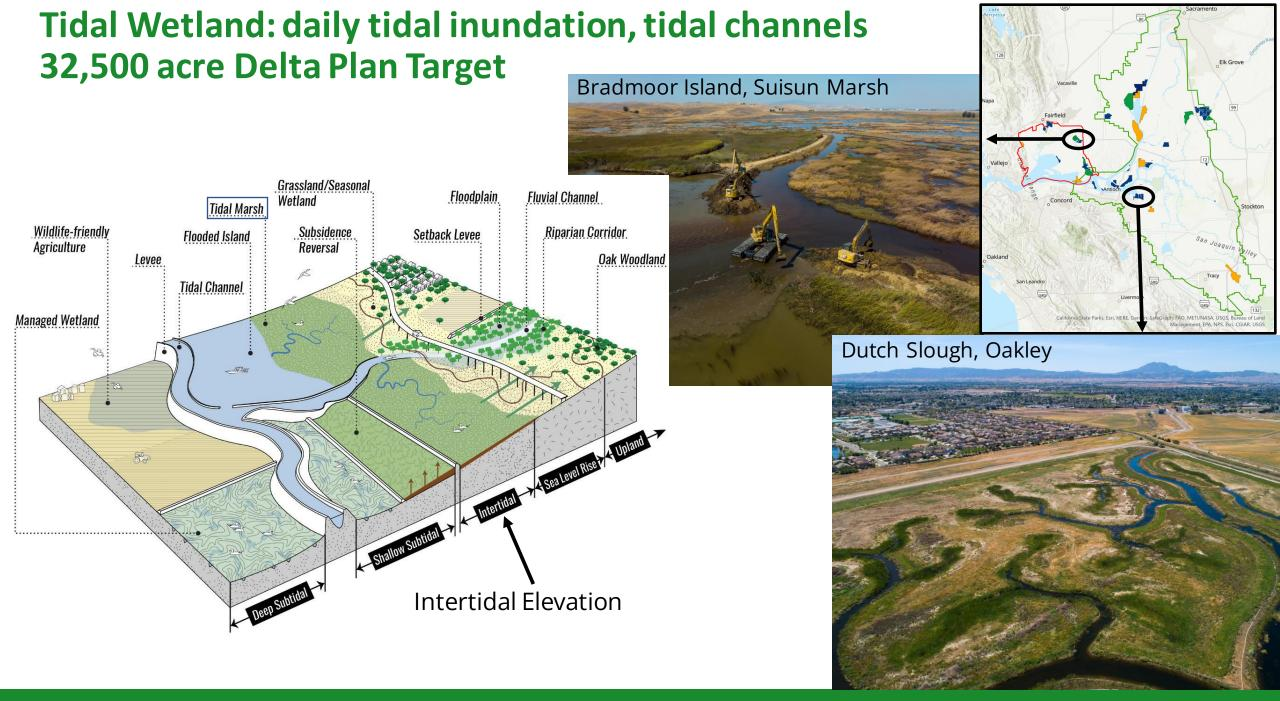
Species Impacts



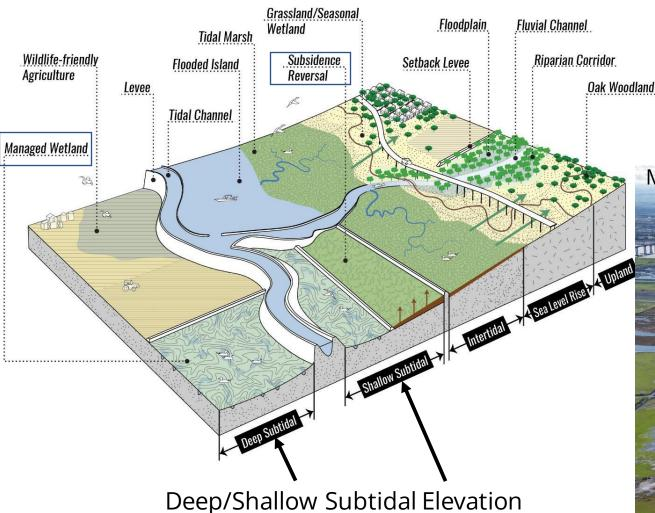
Elevation is Destiny for Restoration







Non-Tidal Wetland: no direct connection to rivers or tides, often subsidence-reversal projects 19,500 acre Delta Plan Target

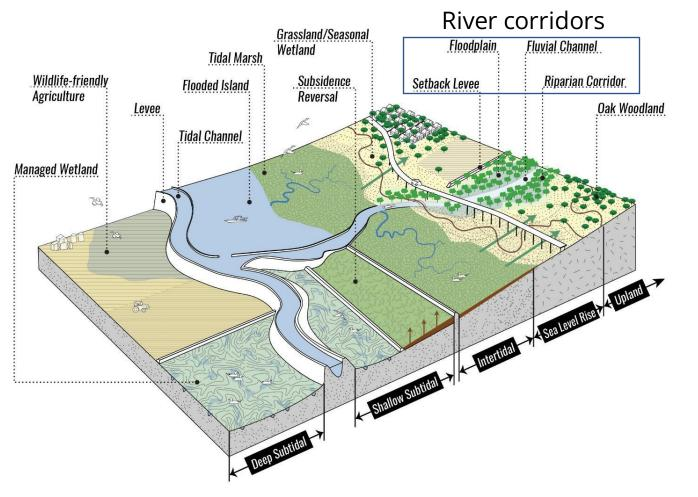


Mayberry Wetland, Whale's Mouth Wetland, Sherman Island

Images: DSC, DWR

Riparian and Floodplain: Connected to river corridors, along levee edges, and groundwater-wetted areas

16,300 acre Delta Plan Target

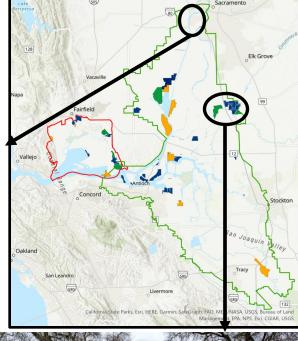


Southport Levee, West Sacramento







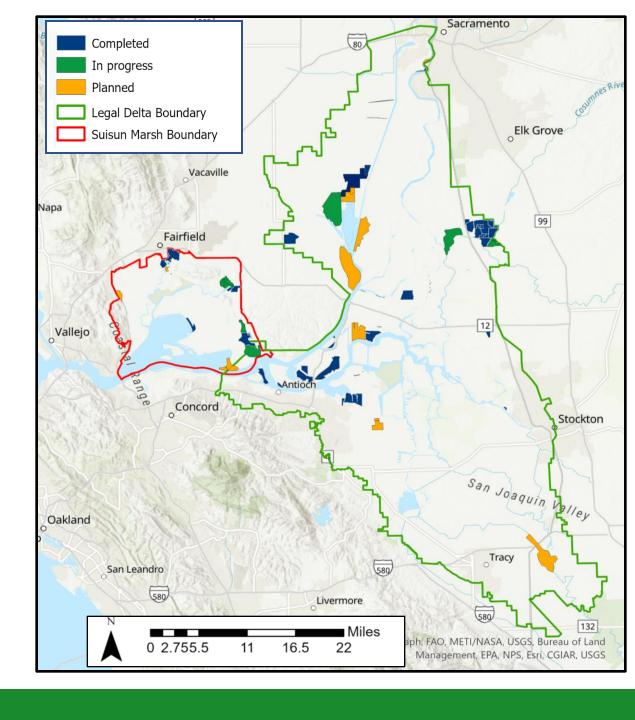


Cosumnes River Preserve, Galt

Review Scope

 Gap: What progress has been made towards restoration targets since 2007?

• **Spatial:** Legal Delta and Suisun Marsh, EcoAtlas Data



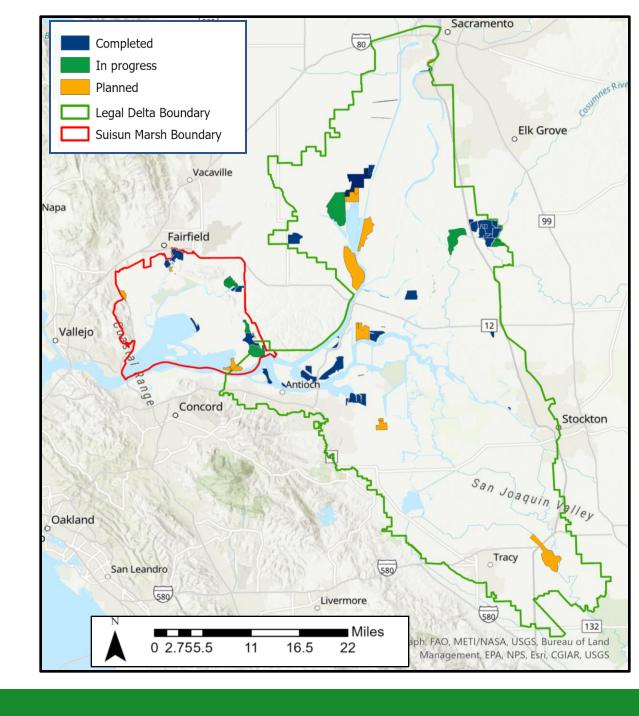
Review Scope

 Gap: What progress has been made towards restoration targets since 2007?

• **Spatial:** Legal Delta and Suisun Marsh, EcoAtlas Data

Projects:

 Planting, construction, and related activities to create new habitat



Review Scope

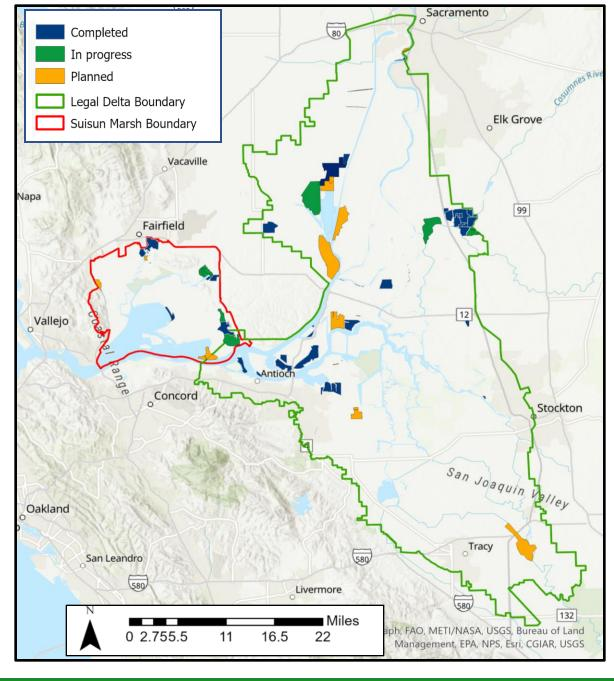
• **Gap:** What progress has been made towards restoration targets since 2007?

• **Spatial:** Legal Delta and Suisun Marsh, EcoAtlas Data

Projects:

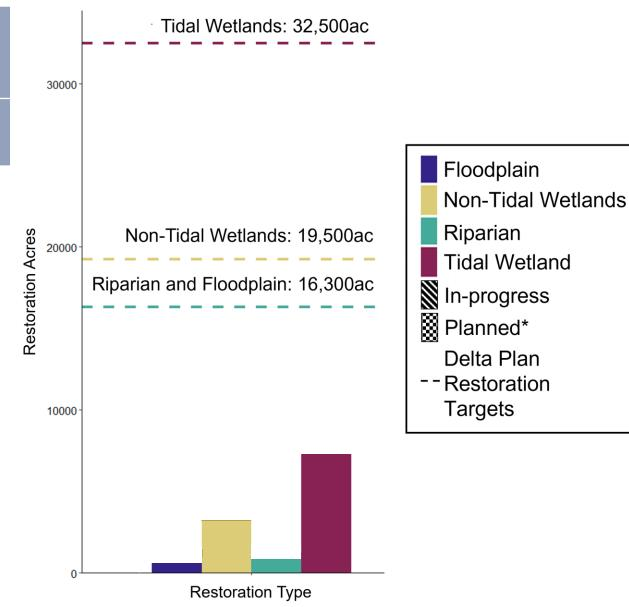
 Planting, construction, and related activities to create new habitat

 Phase: Completed, In Progress, and Planned



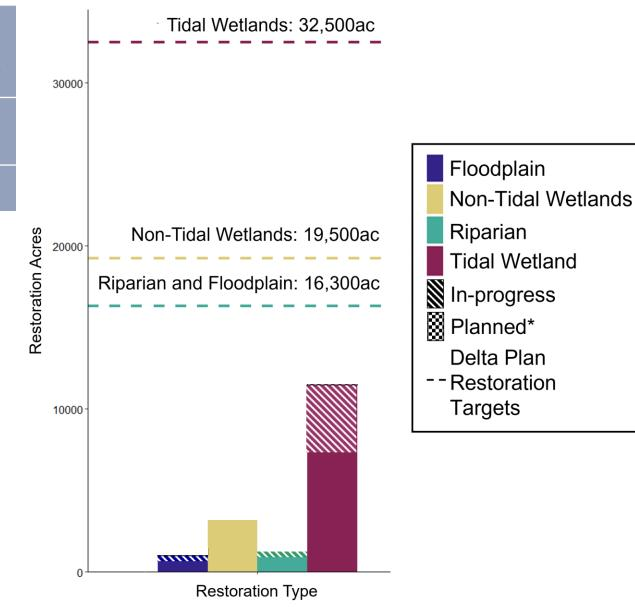
Progress Towards Restoration Targets

<u>Phase</u>	<u>Tidal Wetlands</u>	Non-Tidal Wetlands	Riparian and Floodplain
	7,129	2,777	699



Progress Towards Restoration Targets

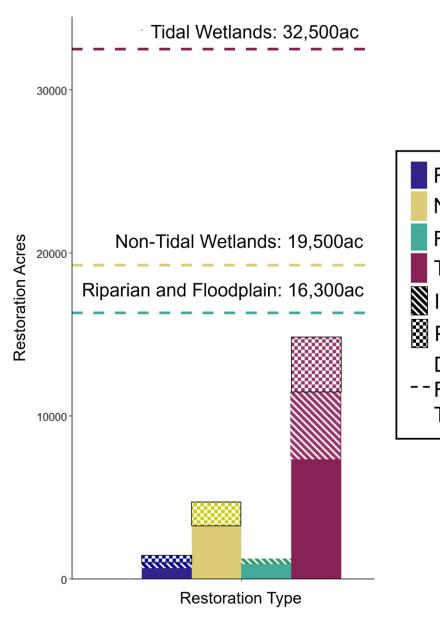
<u>Phase</u>	<u>Tidal Wetlands</u>	Non-Tidal Wetlands	Riparian and Floodplain
	7,129	2,777	699
	4,073	18	690



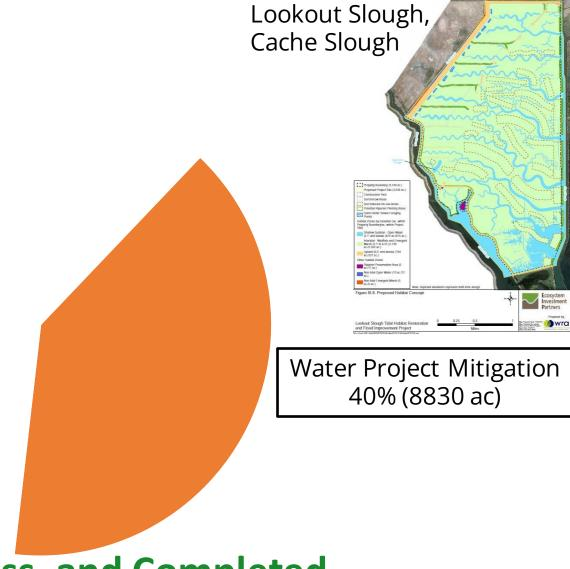
Progress Towards Restoration Targets

<u>Phase</u> Completed	<u>Tidal Wetlands</u>	<u>Non-Tidal</u> <u>Wetlands</u>	Riparian and Floodplain
(constructed) since 2008	7,129	2,777	699
In progress	4,073	18	690
Planned	4,736	1,442	511
TOTAL	14,624	4,238	1,900
Delta Plan Performance Measure Targets	32,500	19,500	16,300

- 64% of total, 88% of tidal wetland restoration acreage completed since 2017
- Restoration projects can take decades to develop

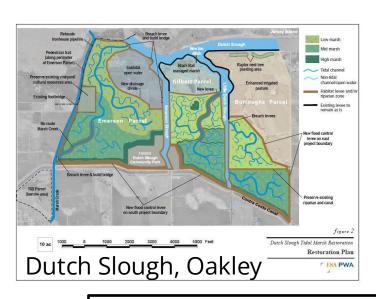






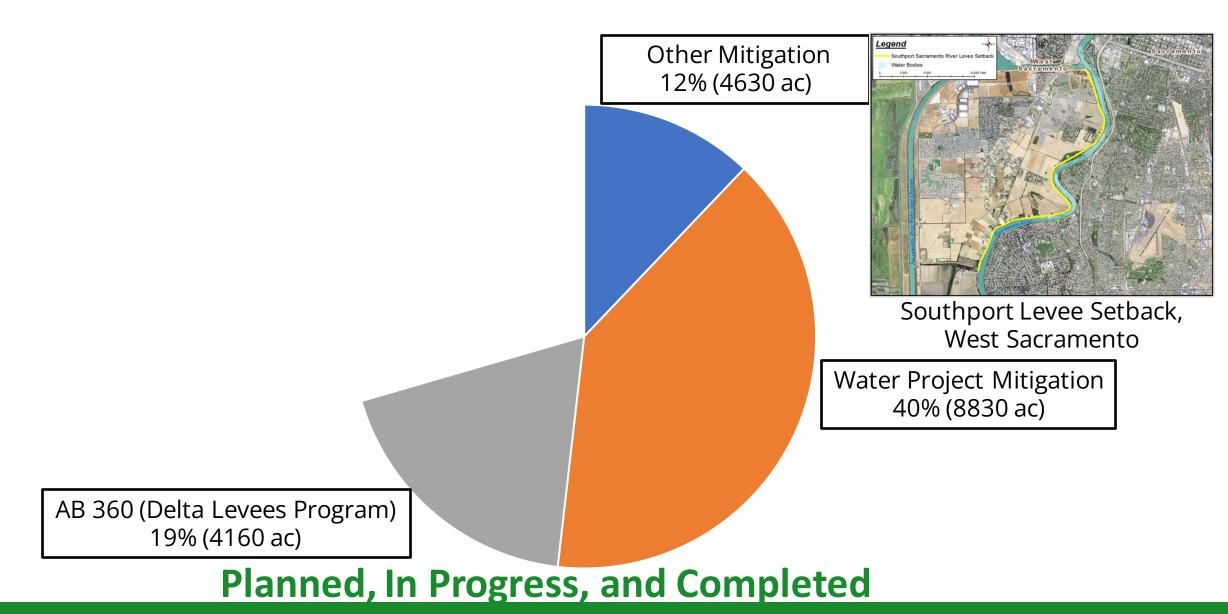
Planned, In Progress, and Completed

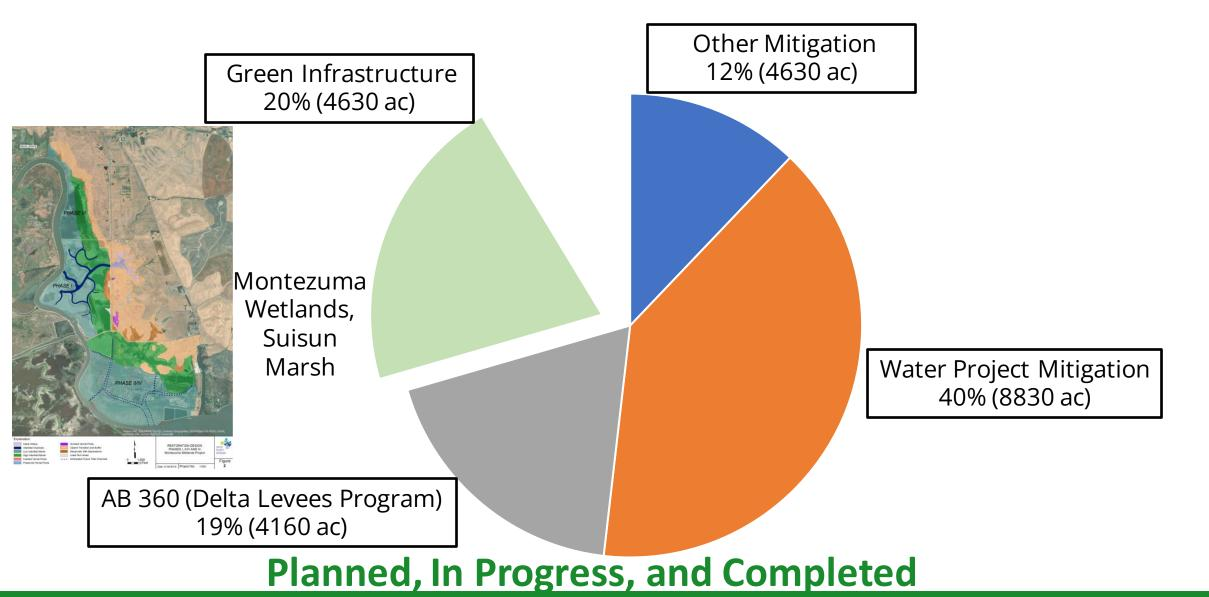




AB 360 (Delta Levees Program) 19% (4160 ac) Water Project Mitigation 40% (8830 ac)

Planned, In Progress, and Completed





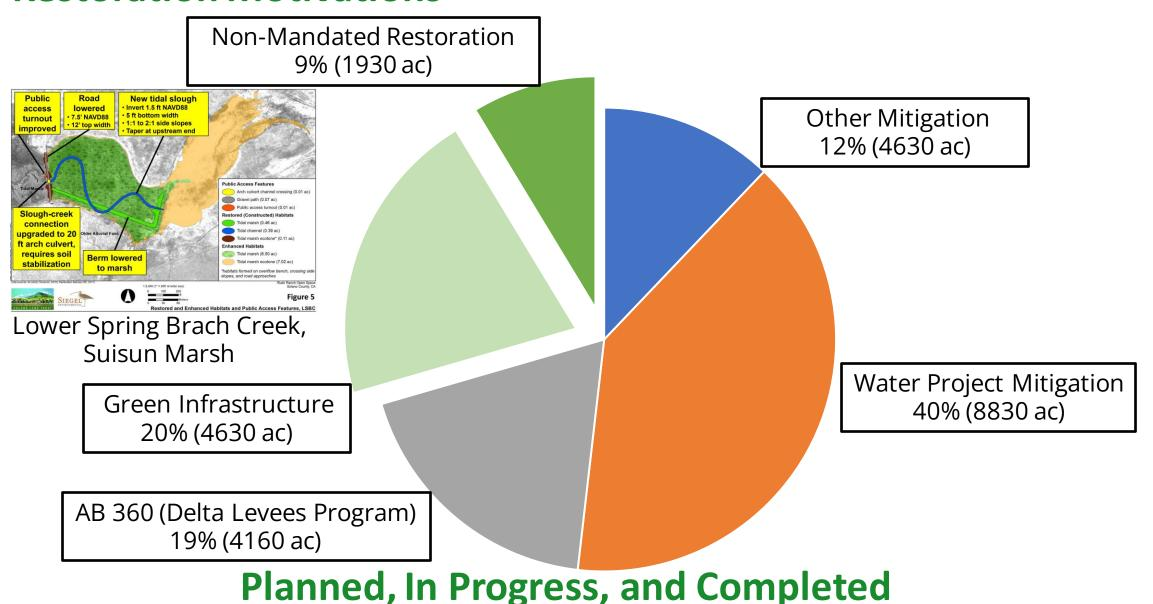



Image: SF Bay NERR

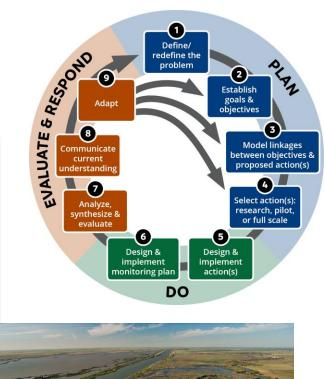
Related Efforts



DELTA STEWARDSHIP COUNCIL

- Delta Plan Chapter 4 and DPIIC Restoration Subcommittee
- System-level ecosystem restoration adaptive management
- Delta Adapts Adaptation Strategy scenario planning
- Delta Plan Restoration Performance Measures









Delta Adapts: Creating a Climate Resilient Future



Thank you

Connect with us



Scan the QR code to subscribe to our listserv



Deltacouncil.ca.gov



@DeltaCouncil



@deltastewardshipcouncil



Delta Stewardship Council



@deltastewardshipcouncil

Data Sources

EcoAtlas about contact data project tracker regi

Bay/Delta : Map | Projects | Groups | Dashboards

EcoAtlas

- Projects clipped to Legal Delta and Suisun Marsh
- Initial projects: **n=178**
- Projects meeting scope: **n=64**

Other Sources

- Agency reports
- DSC Covered Actions
- Expert Interviews

Documents

- CEQA documents
- EcoRestore project fact sheets
- Bond Accountability reports
- If no official documents available: online articles, press releases, other media

