



Draft Great California Delta Trail Master Plan

Delta Stewardship Council December 16, 2021



STATE OF CALLED

pandemic delays

Public outreach and review of the draft Master Plan

Sacramento River Parkway as a segment

2017

2019

Eastern Blueprint Report completed (San Joaquin, Yolo, and Solano

Counties)

Commission designates

Carquinez Strait Scenic Loop Trail as a segment

> Logo updated and new signs installed in Sacramento and West Sacramento

2016Commission designates
Big Break Regional

Trail, Clarksburg Branch

Line Trail, and West Sacramento Riverwalk

as segments

2018

• 2019

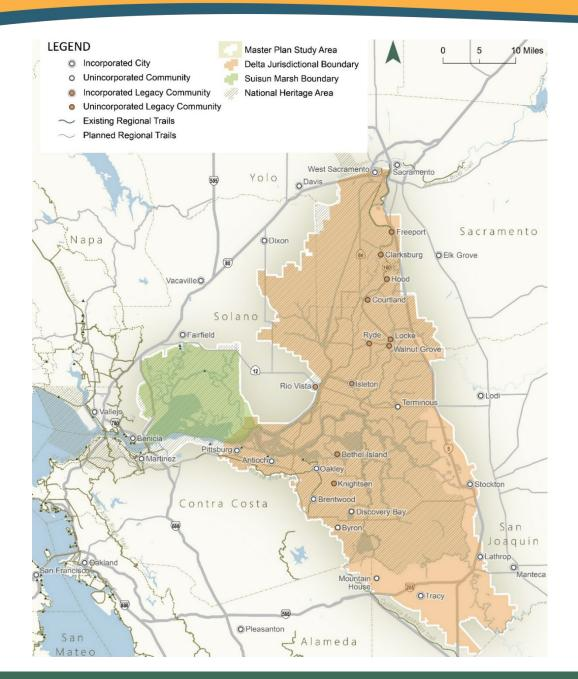
Master Plan kick-off; Stakeholder and Technical Advisory Committees meet

2021 2022

Commission adoption of the Master Plan

We are here





Plan Area

Primary and Secondary Zones

Suisun Marsh

National Heritage
Area
(partial)



Plan Structure

Chapter 1 – Introduction & Overview

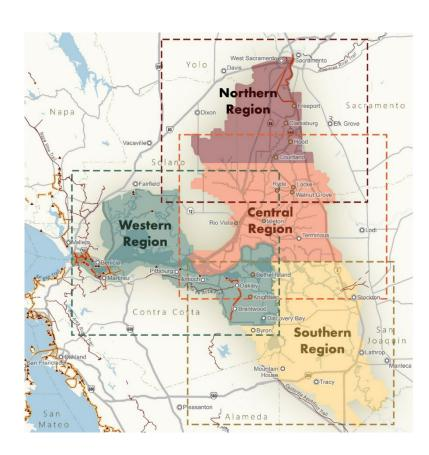
Chapter 2 – Existing conditions

Chapter 3 – Plan Recommendations

Chapter 4 – Trail Design Guidelines

Chapter 5 – Implementation

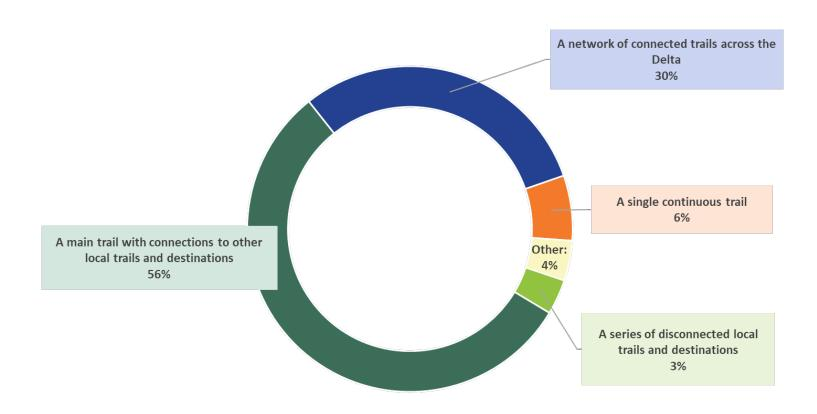
Appendices





Chapter 1: Outreach & Input

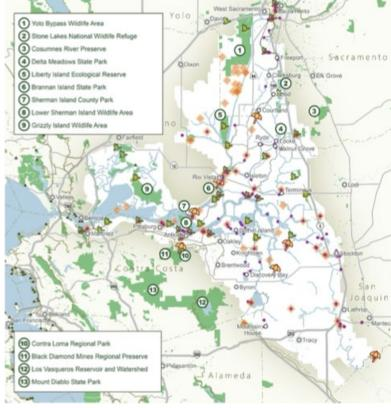
Public Outreach, Technical & Stakeholder Advisory Committees, and Levee Manager Outreach





Chapter 2: Existing Conditions, Opportunities & Constraints







Chapter 3: Trail Types & Maps

Main Trail Corridor
Local Access Trails
Water Launch Sites
Adventure Hubs



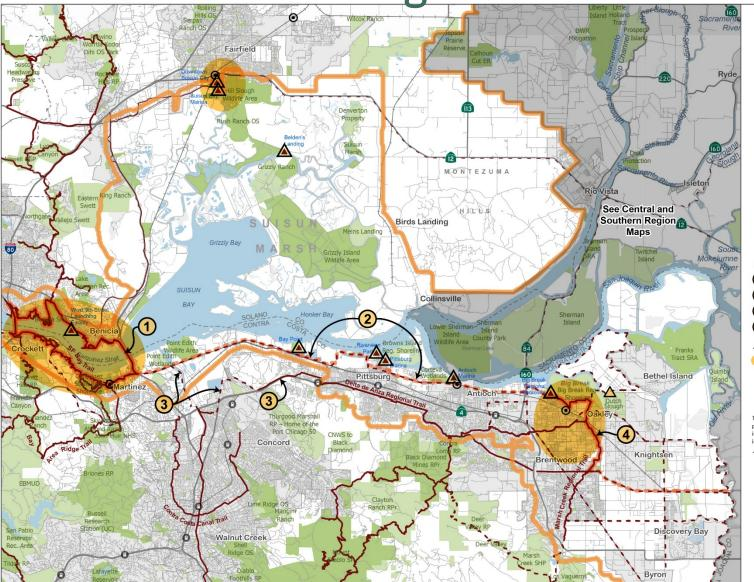








Western Delta Region



Western Delta Region

LEGEND

SF Bay Area Water Trail Sites

BART Stations

Amtrak Stations

Delta Trail Segments (Existing)
 Delta Trail (Proposed/Unbuilt)

Regional/Class I Trails (Existing)

Regional/Class I Trails (Existing)
 Regional/Class I Trails (Proposed/Unbuilt

Regional/Class I Trails (Proposed/Unbuilt)
 Regional Bikeways (Existing)

Regional Bikeways (Proposed/Unbuilt)
 Highways/Major Roads

---- Railway/BART Line

- - - County Boundary

Planning Area

Cities and Places
Water

Protected Lands
Public Access

Public Access

Restricted Access

DELTA TRAIL RECOMMENDATIONS

Carquinez Strait Scenic Loop Trail

2 EBRPD Delta Trail Alginment

3 Delta de Anza Regional Trail

Delta de Anza Regional Trail

Marsh Creek and Big Break Trails

Potential Water Launch Sites

Potential Adventure Hub

À

10 20 Miles

This map has been prepared for general information purposes only. The map is based upon best available information. The background map was created using ESRI information.

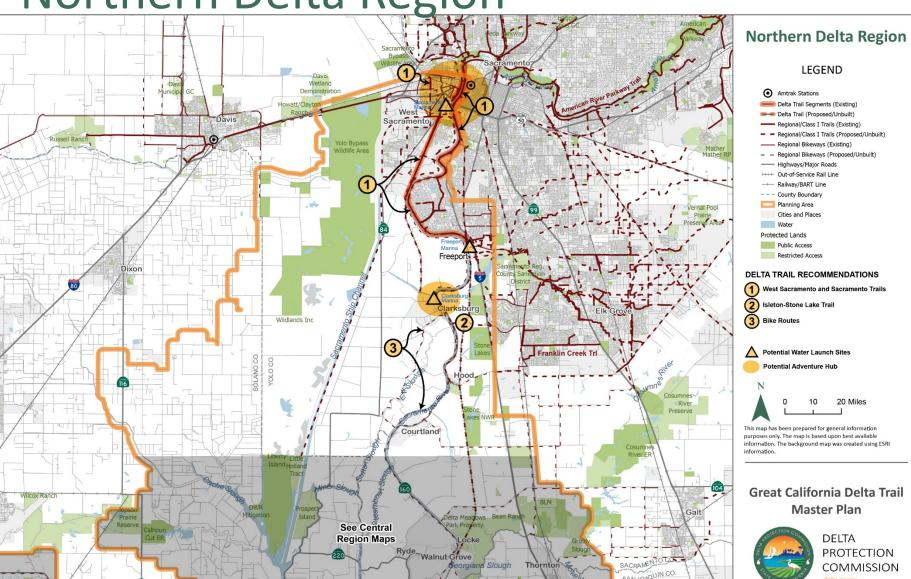
Great California Delta Trail Master Plan



DELTA PROTECTION COMMISSION

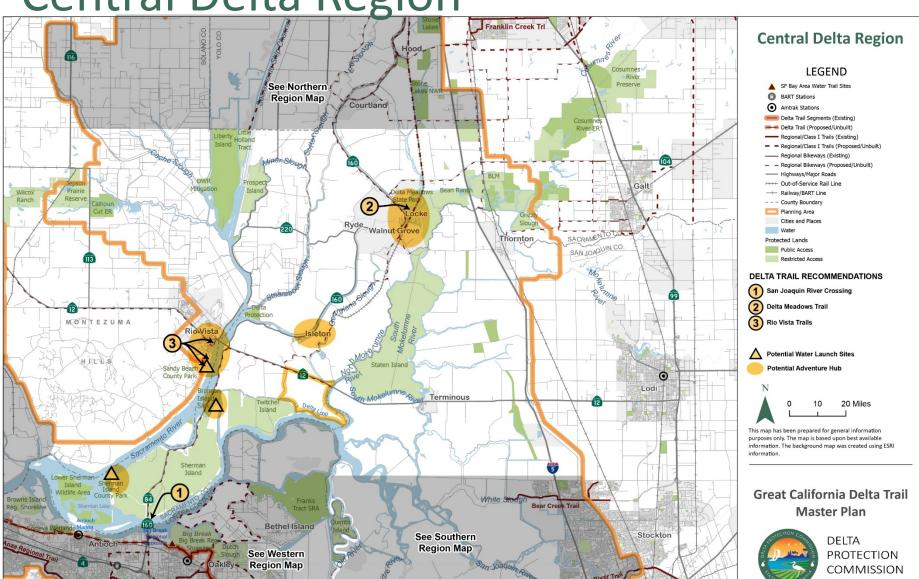


Northern Delta Region



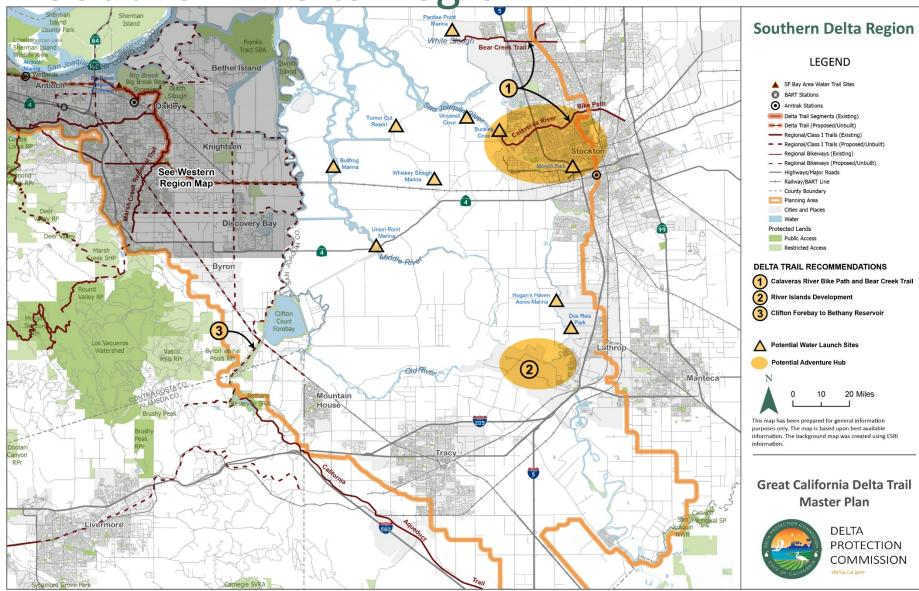


Central Delta Region

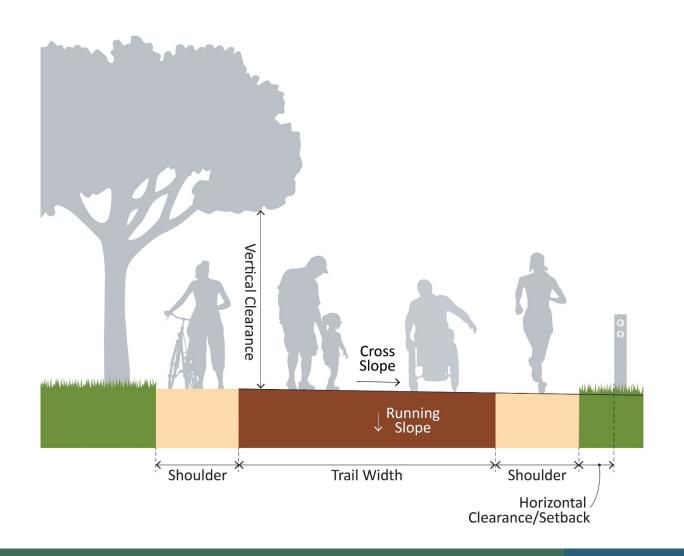




Southern Delta Region

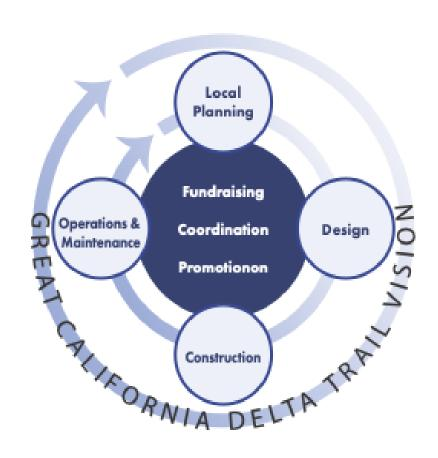


Chapter 4: Context Sensitive Design





Chapter 5: Implementation





Draft Master Plan Next Steps

December 16 - Council Presentation and
Conclusion of Public Review
January 20, 2022 - Commission Considers Final Plan
for Adoption
Promotion and Implementation





The Great California Delta Trail Master Plan (Draft)

Contact:

Virginia Gardiner
Delta Protection Commission
virginia.gardiner@delta.ca.gov

Acknowledgements:

Sofia Zander, Liz Westbrook TrailPeople/Zander Design sofia@sofiazander.com

> Randy Anderson TrailPeople

Adele Lagomarsino, Jeremy Terhune Delta Protection Commission (former staff)